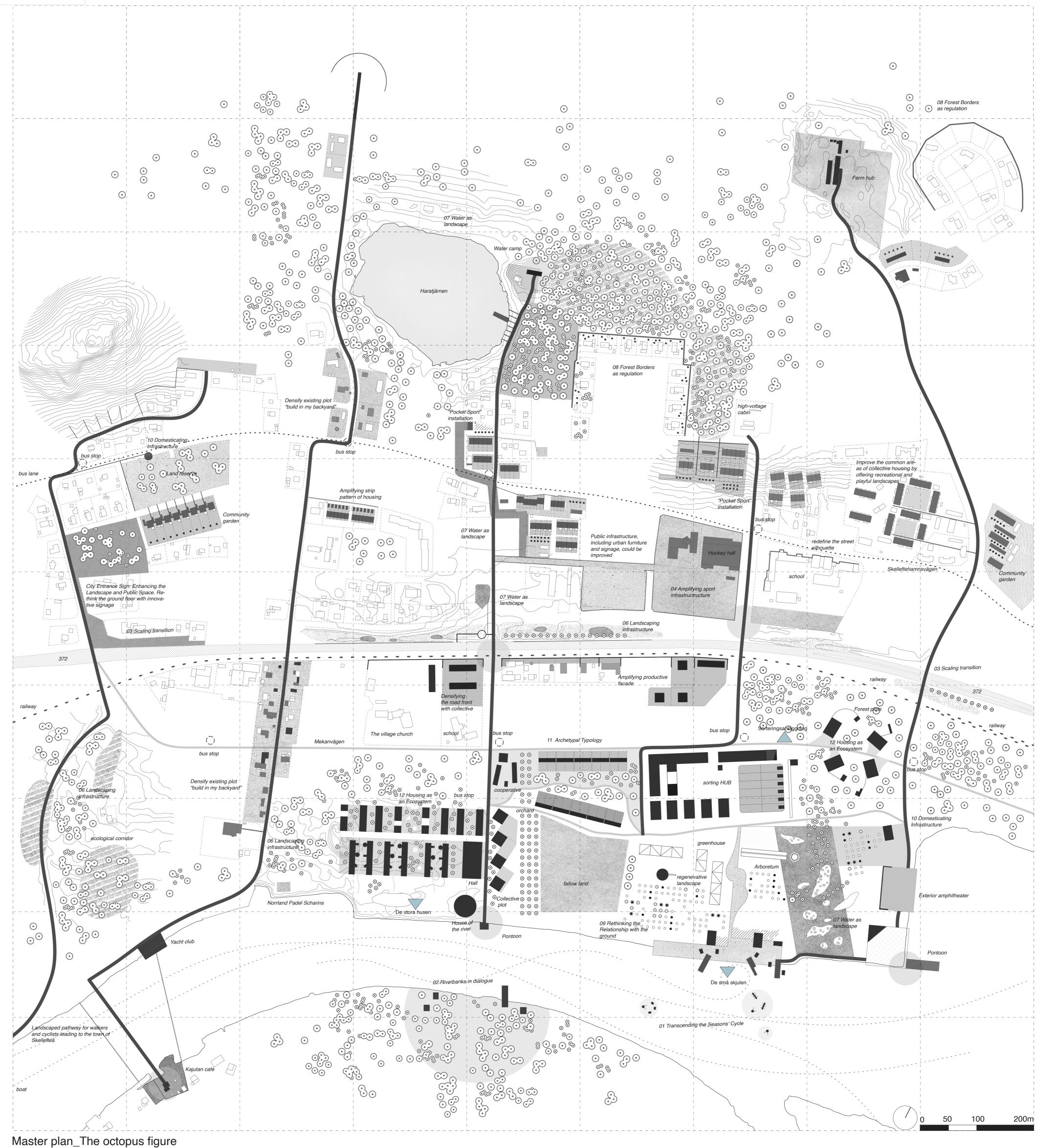
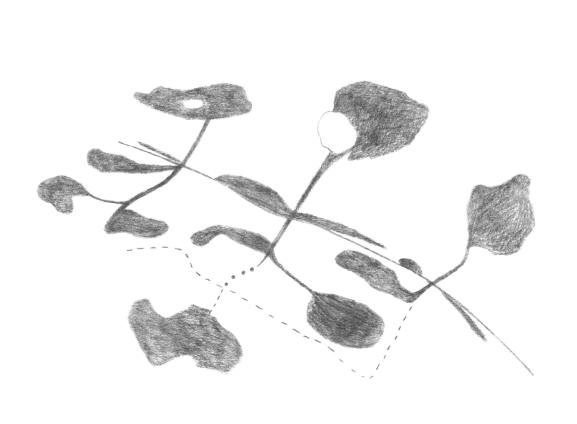
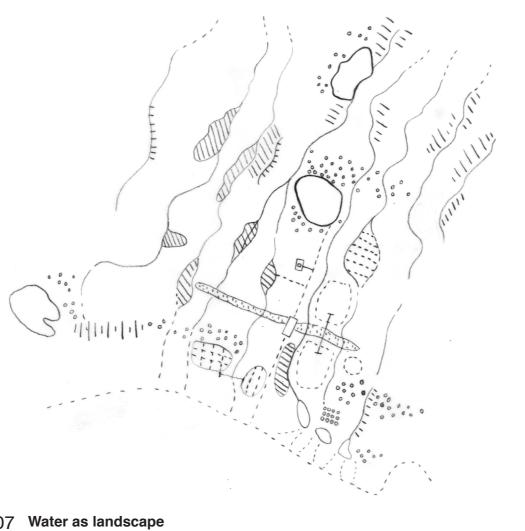

OE661



The Master Plan has been meticulously designed to define essential strategic directions, while showcasing the natural resources from the interior forest to the plain, all the while preserving the surrounding ecosystem. The "transepts" play a key role in connecting structural elements such as infrastructure, lakes, and communal spaces, thereby enhancing connectivity. The plan promotes sustainable mobility by reinforcing existing pedestrian and cycling networks. The integration of the Scharins project into the existing environment is crucial, reinterpreting the site's history to meet current housing needs. The project embraces an inclusive approach by considering the diversity of Ursviken's inhabitants. A participatory process involving residents, local organizations, and stakeholders will be implemented to ensure that all needs are heard and respected.







07 Water as landscape Lakes serve as natural reservoirs and are critical in regulating the water cycle, making them indispensable in water management strategies to address the challenges posed by climate change. By optimizing the use of the existing water network, we can ingeniously design and develop public spaces, including parks, promenades, and recreational areas along rivers and lakesides.